
HISTORY OF

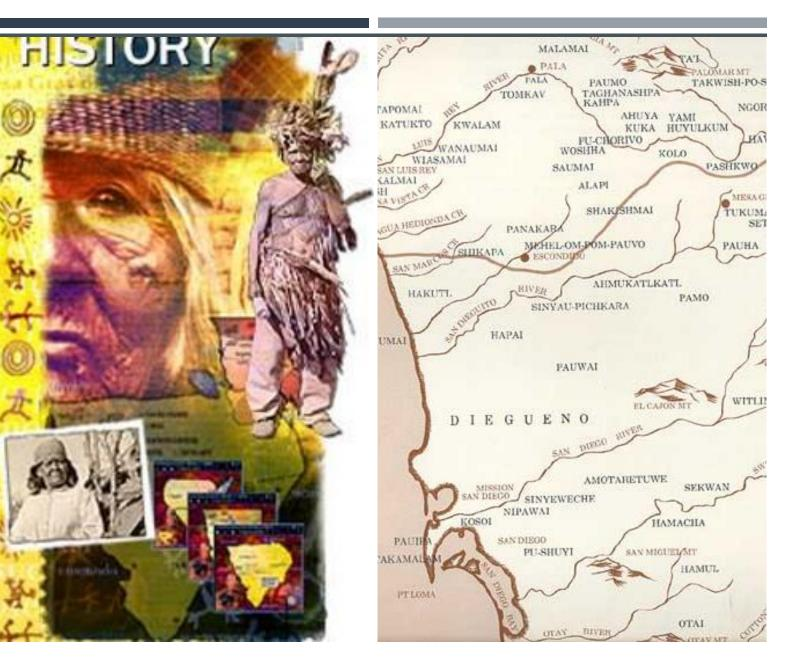
LIVESTOCK GRAZING AT RJER and HCWA

(JAMUL RANCH)

HISTORY DOESN'T START WITH THE COW



INDIGENOUS PEOPLES





INDIGENOUS 'LIVESTOCK' (BROWSERS)





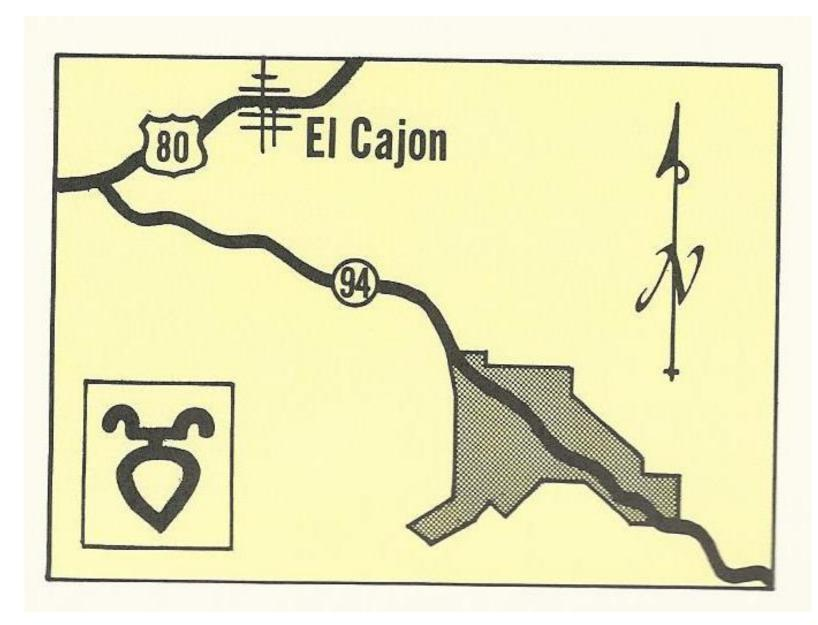
Livestock Grazing Starts Here

HISTORY

1769-1821 - Spanish Period – Missions and exploration
1821-1848 - Mexican Period – Mexican settlement and development of Rancho system
1848-Present – American Period following Mexican / American War

MEXICAN RANCHERO PERIOD





1829 GRANTED TO PIO PICO

Last Mexican Governor prior to treaty of Guadalupe-Hidalgo (1848)




AMERICAN PERIOD



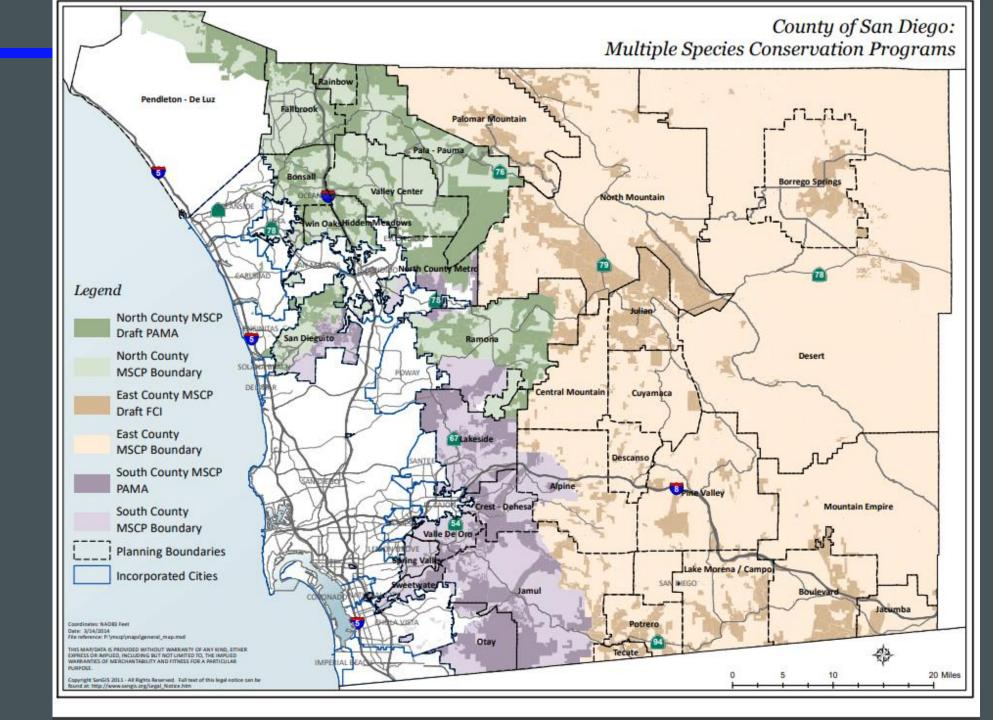




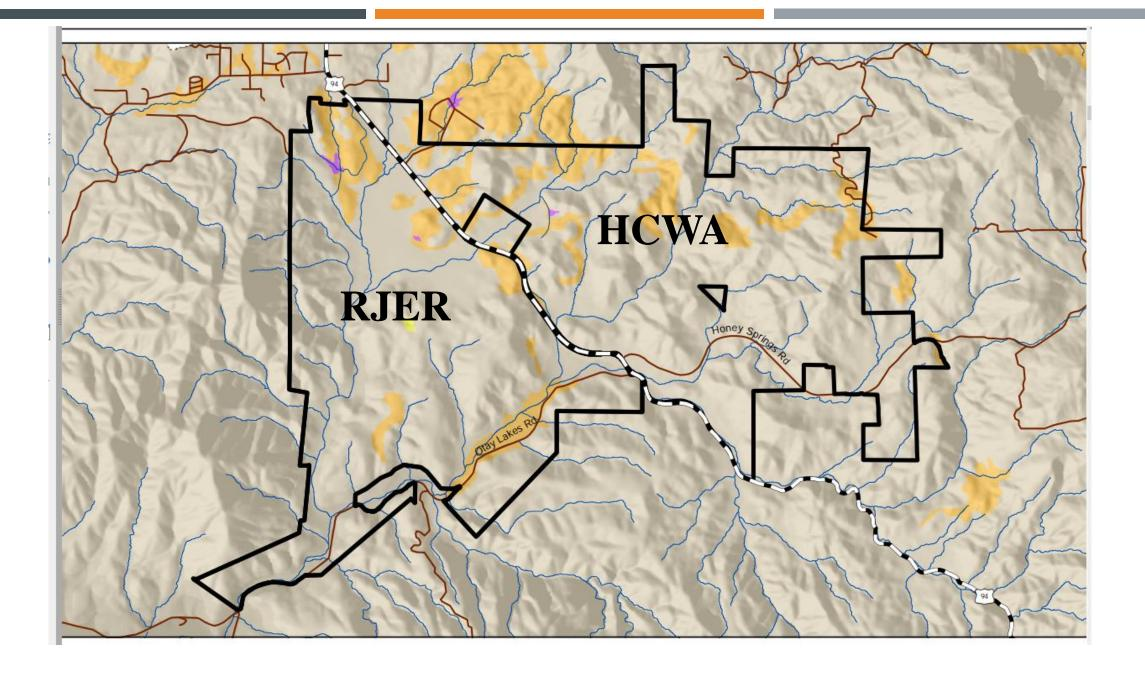


GEORGE R. DALEY PURCHASED IN 1929

SOUTH COUNTY MSCP 1997







OVER 200 YEARS OF GRAZING

THEN.....





Baseline Biodiversity Survey for the Rancho Jamul Ecological Reserve

U.S. Geological Survey Final Report

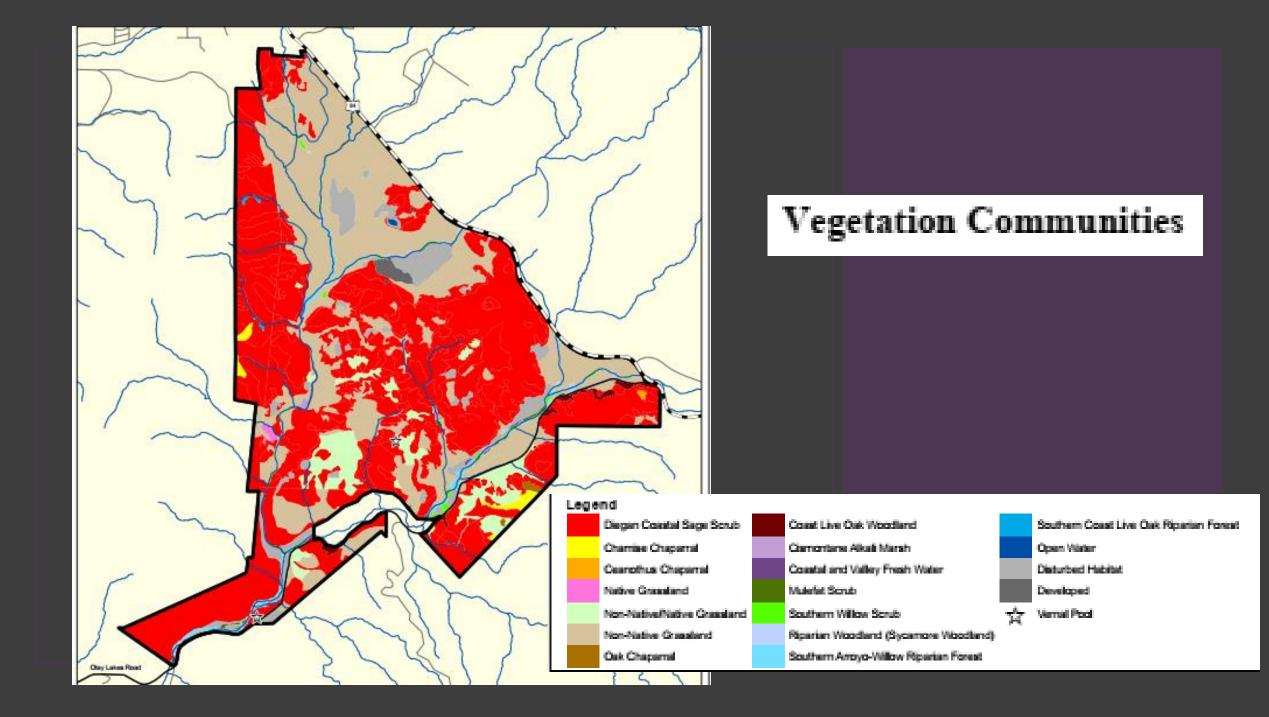


Prepared for:

California Department of Fish & Game

U.S. DEPARTMENT OF THE INTERIOR U.S. GEOLOGICAL SURVEY WESTERN ECOLOGICAL RESEARCH CENTER

Baseline Surveys 1997 - 2004



Vegetation Communities

Legend

Diegan Coastal Sage Scrub

Southern Mixed Chaparral

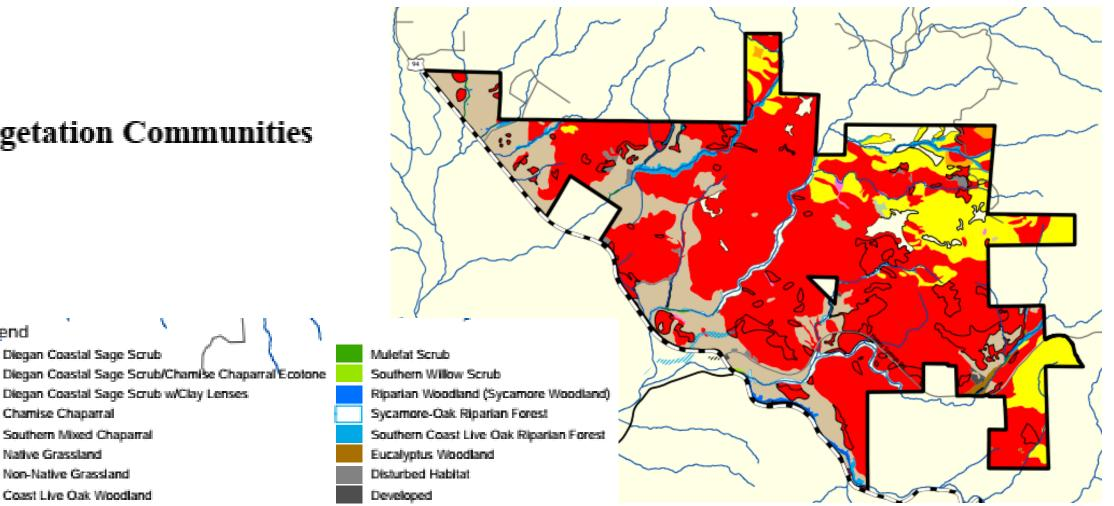
Coast Live Oak Woodland

Chamise Chaparral

Native Grassland

Non-Native Grassland

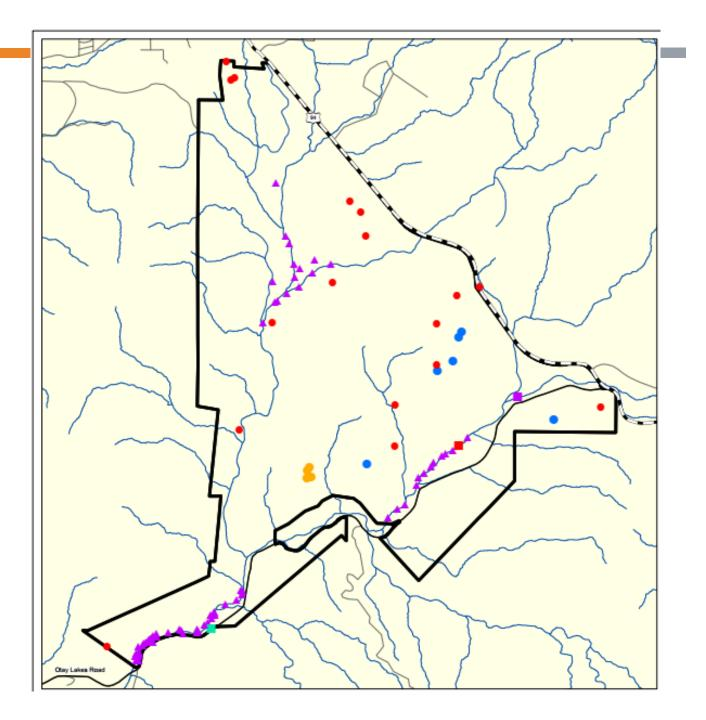
Diegan Coastal Sage Scrub w/Clay Lenses



Threatened and Endangered Species

Legend

- California gnatcatcher
- Historical California red-legged frog Location (1950)
- Least Bell's vireo
 - Otay tarplant
 - Peregrine falcon
- Quino checkerspot
 - San Diego ambrosia

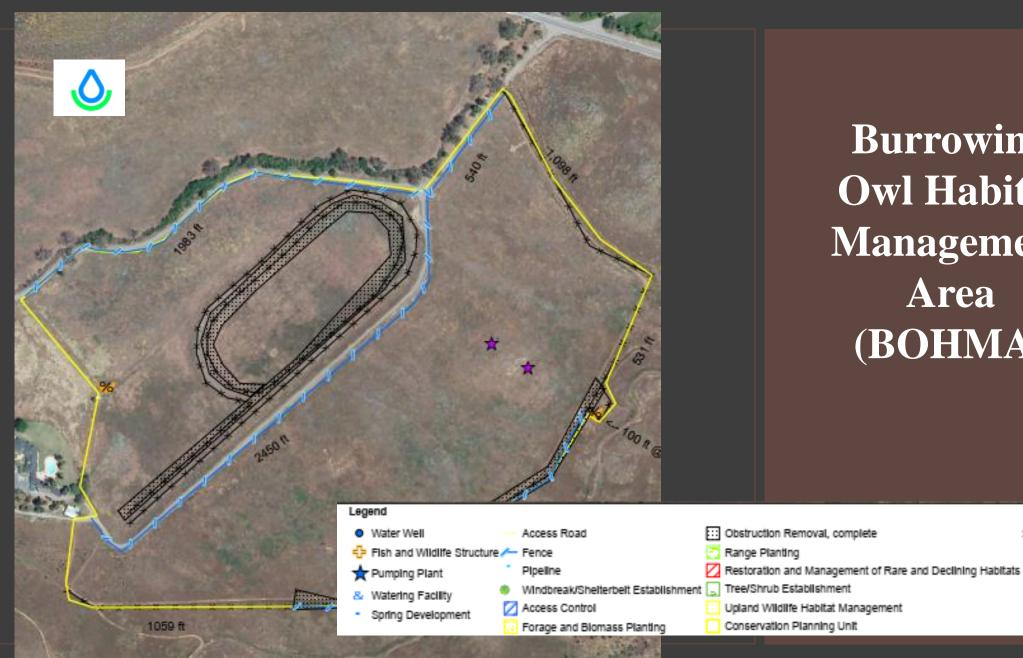




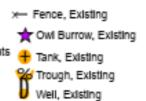
Burrowing Owls (BUOW)

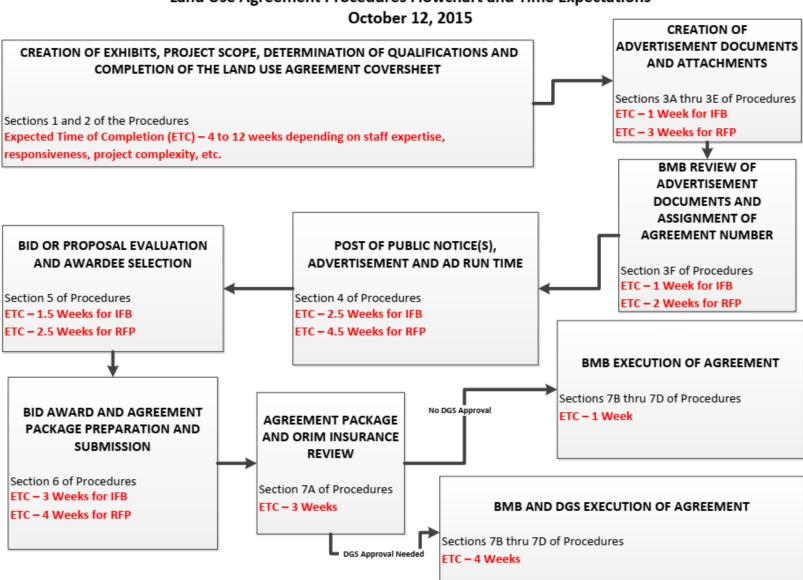
- 2006 & 2007 Artificial Burrows Installed
- 2006-2013 Herbicide and Mowing >10 acres
- 2012 Burrows Rehabilitated and New Added
- 1-2 Wintering BUOW



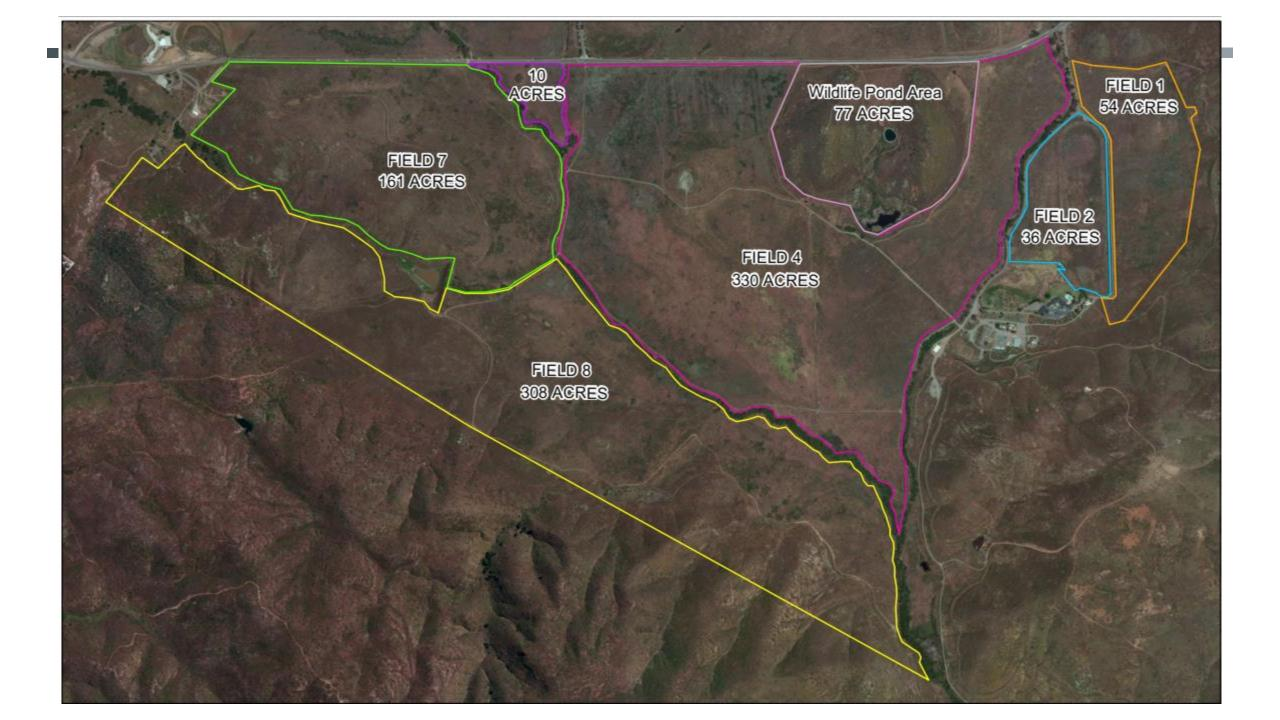


Burrowing Owl Habitat Management Area (BOHMA)





Department of Fish and Wildlife Land Use Agreement Procedures Flowchart and Time Expectations






2014 Plan


- 5 Year Limit
- Max 100 AUM
- No usage or biological monitoring (required)
- Development of pastures and facilities (wildlife friendly fencing)



03-21-2014 17:45:0







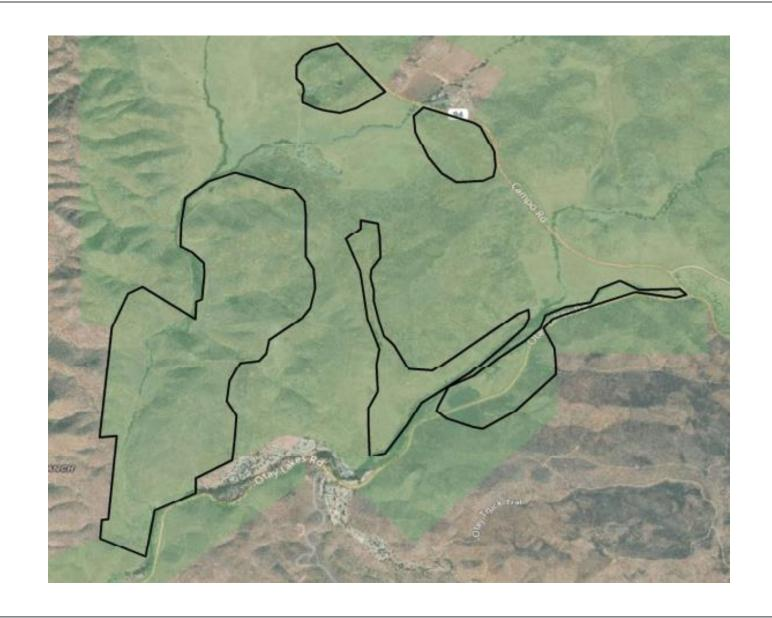




Gate Fire

May 20, 2017





September 1, 2017 Expansion

- 600 acres of 'Softline' (Ecological Sites)
- CDFW Replaced existing fencing along Otay Lks Road



April 2018


2019 PLAN

RFP vs IFB

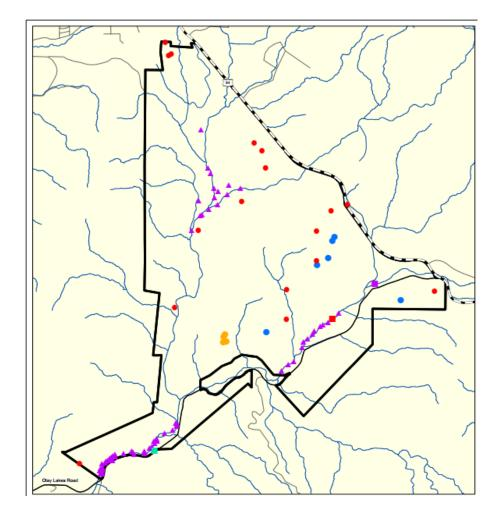
- Expansion into HCWA
- Usage monitoring
- Long term monitoring
- Exclusions (not required in CDFW Permit



RETURN OF CATTLE TO HCWA



"WE KNOW WHAT HAPPENS WHEN WE DO NOTHING"





COME WITH ME (NEIL DEGRASSE TYSON, COSMOS)