
San Dieguito River / Fairbanks Ranch – Rancho Santa Fe Invasive Plant Removal and Stream Enhancement Project



San Dieguito River Valley Conservancy Jonathan Appelbaum, Conservation Manager November 14, 2018

#### San Dieguito River Valley Conservancy

• Established 1986

• Full-time staff: 3

Three Pillars:
Conservation
Education
Recreation



#### **Project Funders**



#### Project Partners

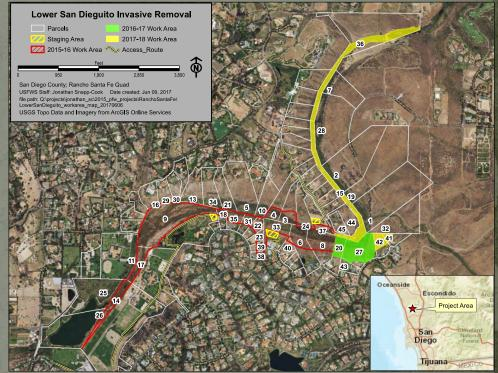






#### Goals and Objectives

- Restoration and Enhancement of 181 acres over 2.5 river miles. Including;
- Remove invasive plant species (Arundo, Pampas grass, palms, Eucalyptus, etc.)
- Reduce fuel levels
- Educate neighboring landowners about environmentally responsible, drought tolerant, and fire resistant landscaping and best management practices for fuel reduction.



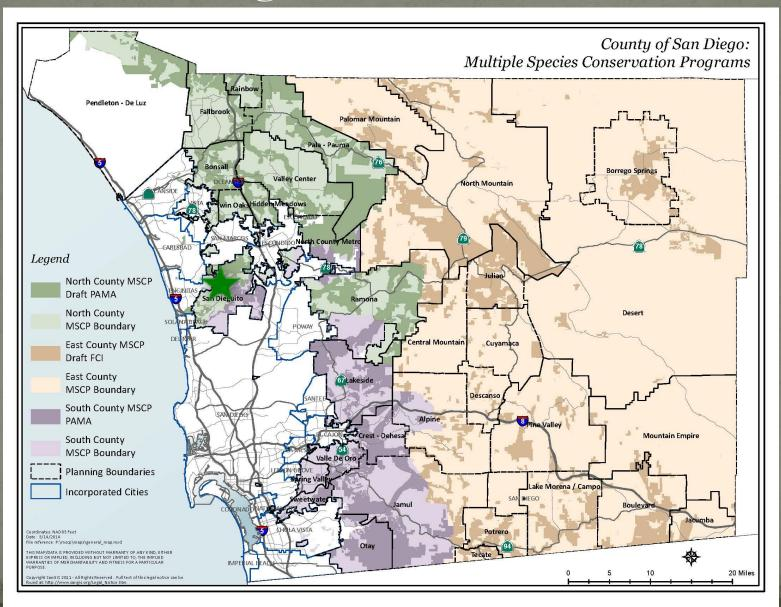
#### Permits

 Section 1602 LSAA (permit held by San Dieguito River Park Joint Powers Authority [JPA])

• Programmatic permit covers Invasive Species Control Efforts throughout the watershed.

 USFWS Technical Assistance Letter (through Partners for Wildlife Program)

#### Regional Context



#### Watershed Context

 Upstream connections to Crosby HMA & Del Dios Gorge County Open Space, Lake Hodges, Lusardi County Parks, etc.

 Downstream receiving waters include San Dieguito Lagoon – CDFW Ecological Reserve, Marine Protected Area (MPA).





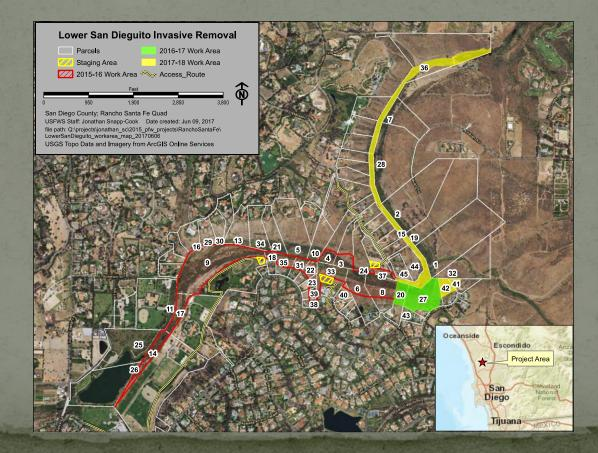
#### **Biodiversity Benefits**

MSCP Covered Species
LBV (Crosby HMA, Lake Hodges)
CAGN (Lusardi County Park)
Cactus wren (Lake Hodges)
Quino checkerspot butterfly (host plant present within RSF Arroyo Preserve)

Other Target Species
Southwestern Pond Turtle
Southern Steelhead (NOAA/NMFS Core 2 population)

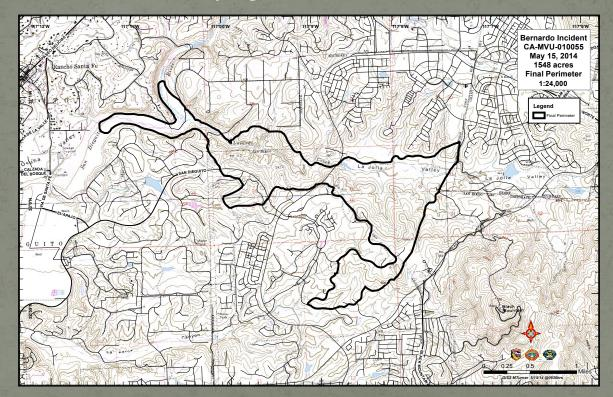
#### Land Ownership

90% Private / 10% Public – Conserved Land
Relationship to Conserved Lands



#### Fire History & Context

## Fire History – Witch Creek Fire 2007, Bernardo Fire 2014, Unnamed Fire 1943



## MSP Strategic Plans

Invasive Plant
 Strategic Plan
 (CBI 2014)

 Fire & Connectivity Strategic Plans (in progress)

 Monitoring Strategic Plan (TBD)



#### Implementation

Outreach to private landowners for ROE
Preliminary Implementation Schedule for Phases I-VI
Recommended for funding under Prop 1 (provisional)



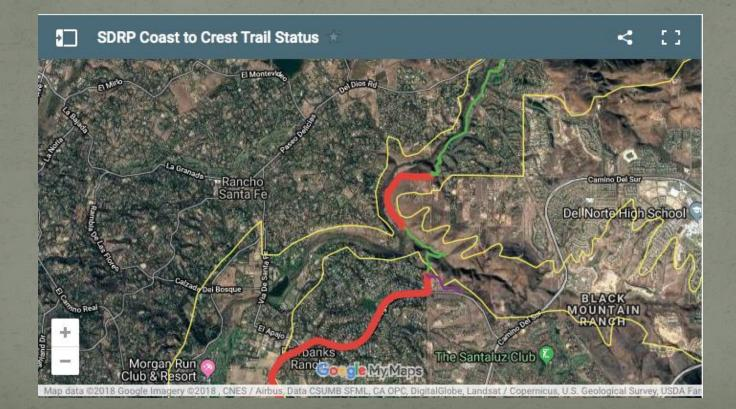
#### Citizen Science Monitoring

- Avian Surveys Palomar Audubon Society
- Herp Surveys NAFHA/SWFA
- Botanical Surveys Angelique Hermann
- Wildlife Cameras SDRVC
- "Stacked Cube" Sampling -UCSD Intern Ryan Blaich
- Drone-based Remote Sensing - Airspace Consulting, Inc.



#### **Recreational Resources**

# Lusardi County ParkCoast to Crest Trail



## Acknowledgements

• Appreciation to our funders and project partners at:

- USFWS
- USDA NRCS
- PatagoniaCNPS
- CNPS San Diego Chapter
- Fairbanks Ranch Association
- Rancho Santa Fe Association
- San Diego Foundation
- San Dieguito River Park JPA
- County of San Diego Department of Parks & Recreation
  Del Dios Habitat Protection League

## CONTACT



Jonathan Appelbaum ionathan@sdrvc.org www.SDRVC.org 858-755-6956